
Copyright 2011 Ramblefeet LLC. All rights reserved.

Ramble


Custer State Park

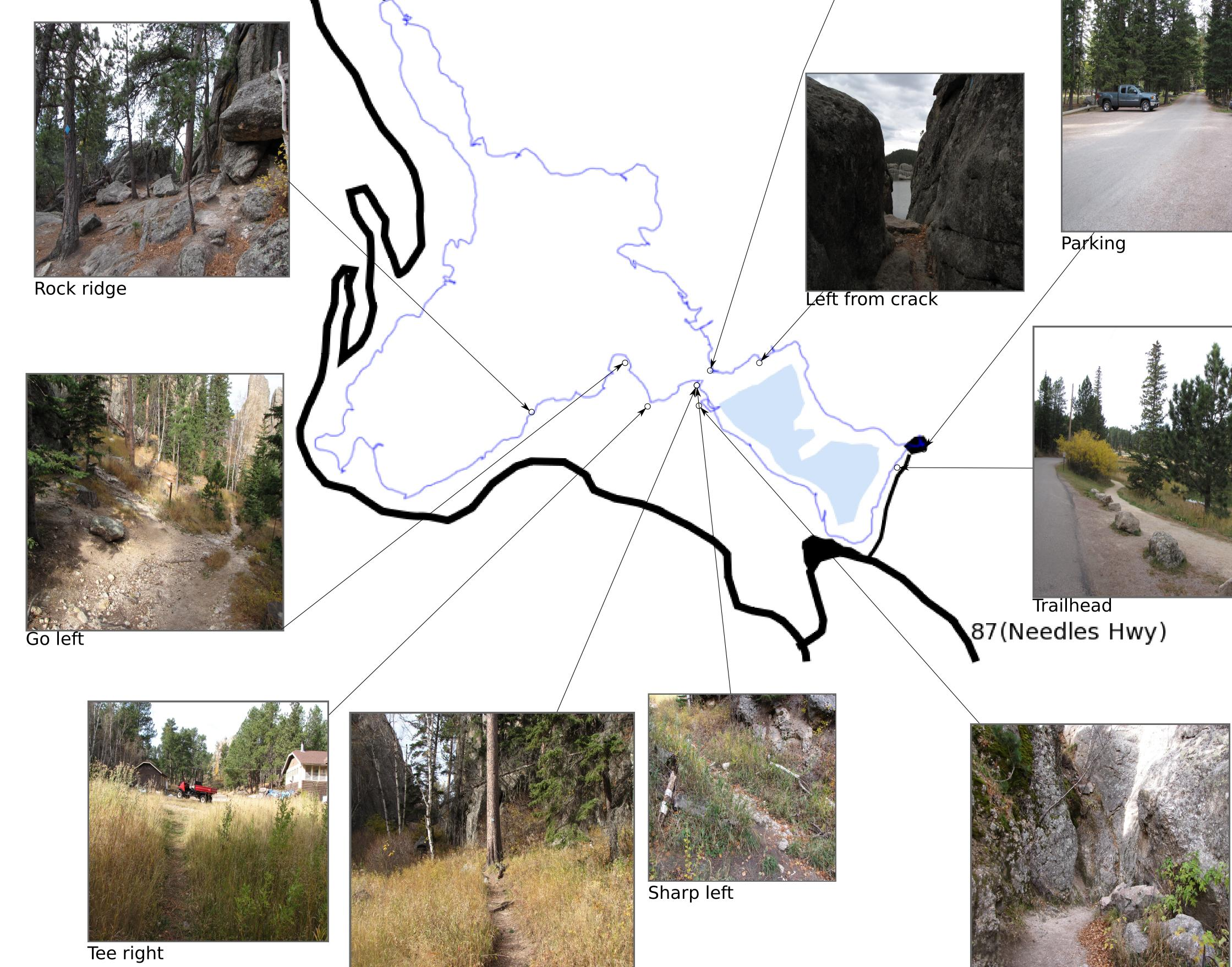
Sunday Gulch Trail




Stay right

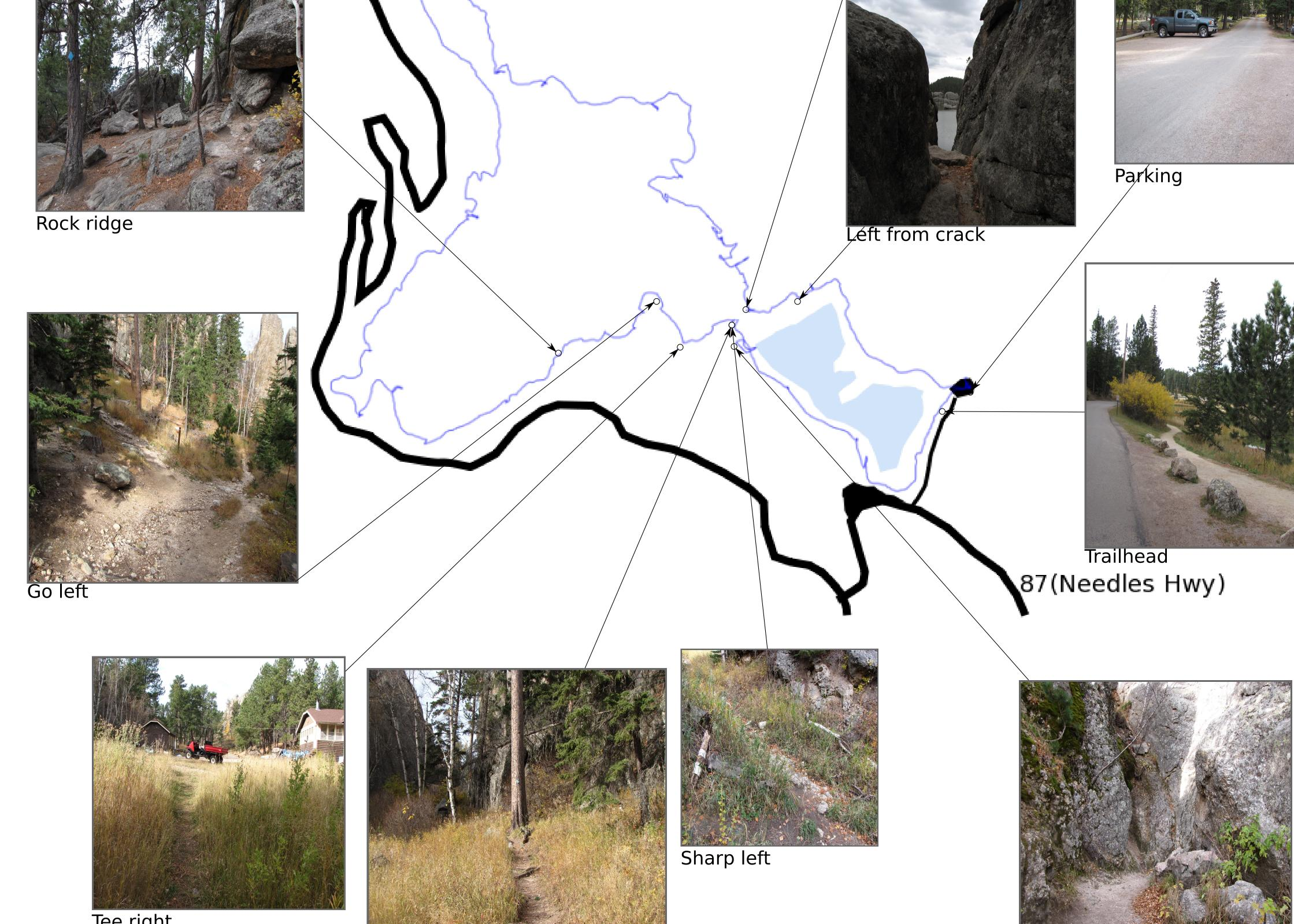
87







Stay left







## Follow the blue



Mile	Name	Description	Directions
0.10 0.66 0.84 0.84	Parking Trailhead Left to crack Sharp left Follow the blue Tee right	Follow the trail left then right through the crack	From the junction of Interstate Hwy 385 and South Dakota Hwy 87 about 3 miles south of Hill City, follow SD 87 south as it winds it's way up 5.8 miles to a junction with SD 89.
1.24 2.87 4.36 4.46	Stay left	At the trailhead sign, take a left and cross the bridge	Take a left to continue following 87 into the Sylvan Lake area of Custer State Park. Stop at the entrance station to pay for an entrance permit, then follow the right edge of Sylvan Lake counterclockwise till you reach a large parking lot.43.845888 -103.559789